

# Google Crisis Response Activities

**France Lamy** 

22/10/2009


## **Crisis response -- why Google?**



#### Google Mission Statement:

Organize the world's geographical information and make it universally accessible and useful






### What We Do at Google



- Respond in times of crisis -- Rapid Data Access/Dissemination
- Build/extend tools -- Common Operating Picture
- Empowering Local Users and developers
- Increasing Awareness about technology available
- Coordinate with other organizations, teams



# People as sensors



Let the community be an active participant and allow anyone to generate content



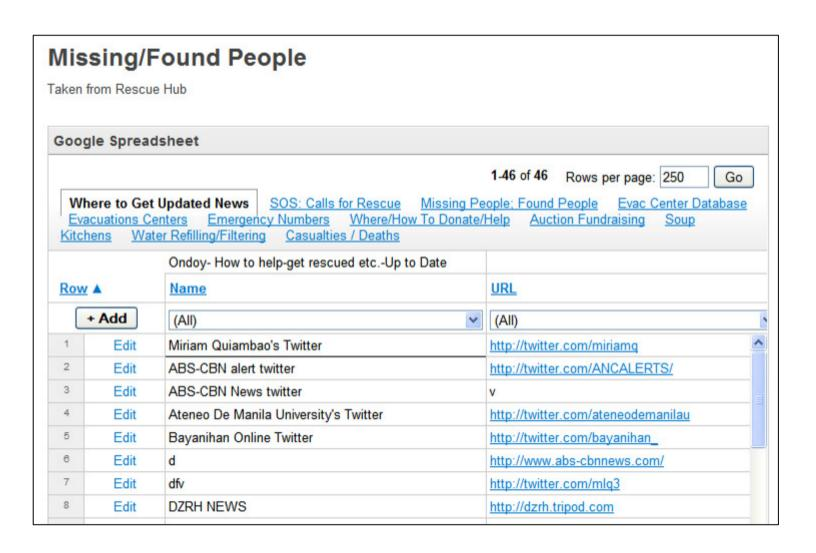
## ...some recent examples



# Typhoon Ondoy

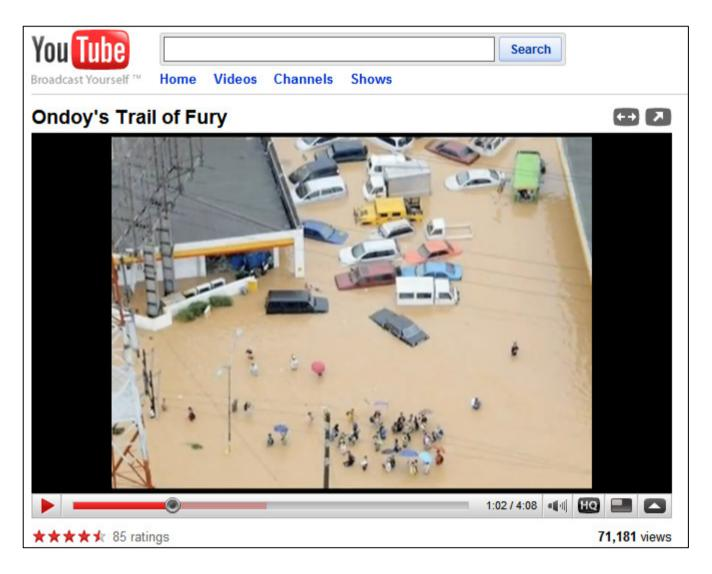
## To spreadsheet





## To YouTube





## To Blogs

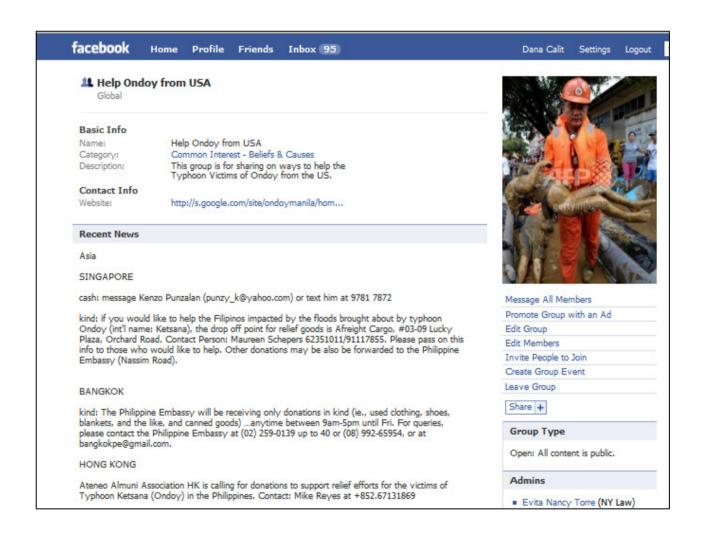




Google Confidential and Proprietary

#### To Facebook

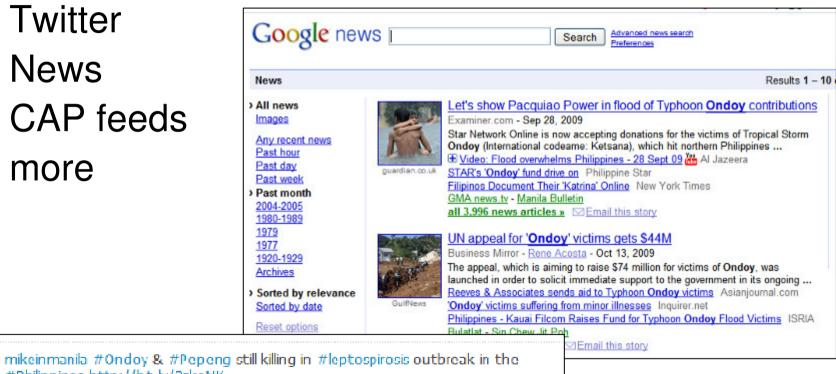




#### To Feeds



- Twitter
- News
- CAP feeds
- more

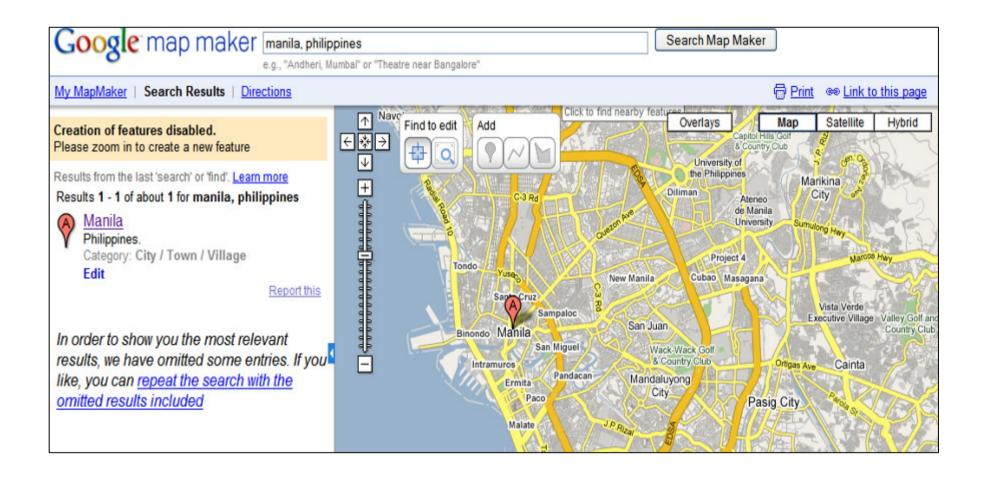




Google Confidential and Proprietary

## To Map Maker





## To high resolution imagery



#### The Plan...

- Google contracting with GeoVantage
- Target planning underway
- Raw imagery, GIS/kml format
- 3 meters resolution
- Dates: coming week

#### GeoVantage Pod

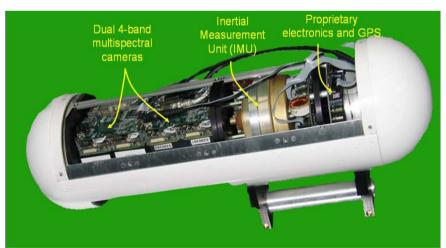
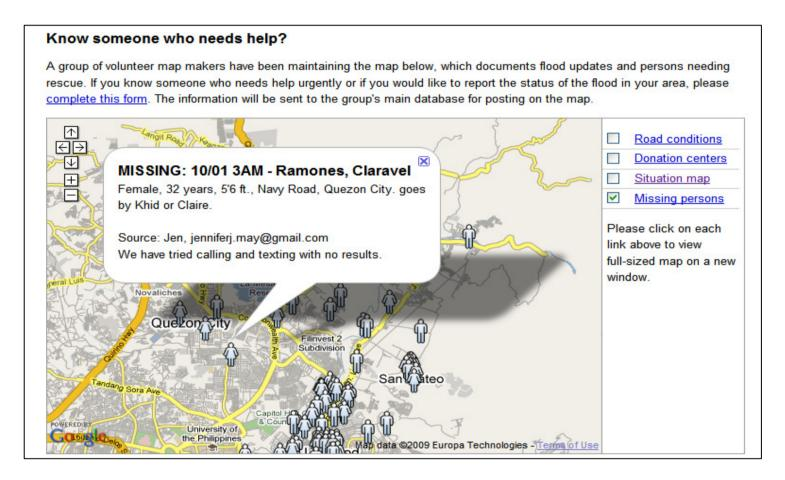


Photo: GeoVantage

## All brought together...





## ...some recent examples



# Map maker



#### Get the latest download: Africa, .shp and .kml, Jul 14, 2009



Data file with all the roads, POIs and businesses in Africa added in Google Map Maker

Intended for use by...

- Non-profit entities
- Government agencies
- Individuals with non commercial intent

## Map Maker pilots across Africa



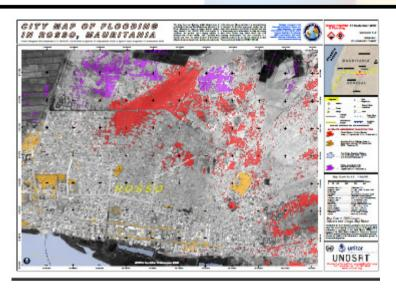
#### OCHA, UNECA, UNOSAT, WFP/ITHACA -- UNGIWG



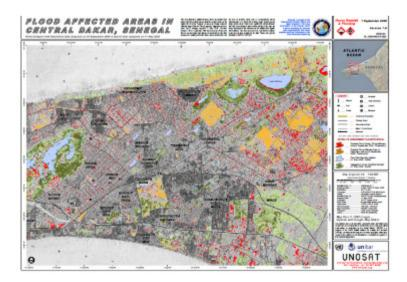
http://maps.google.com/help/mapmaker/

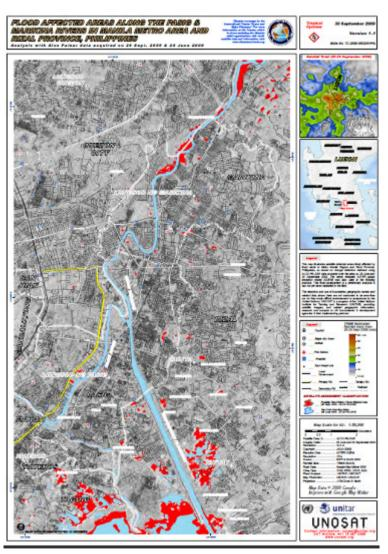
### **UNOSAT – mapping flood affected areas**





West Africa flooding, Sept. 09





Typhoon Ketsanalide Nija Grid Populetary

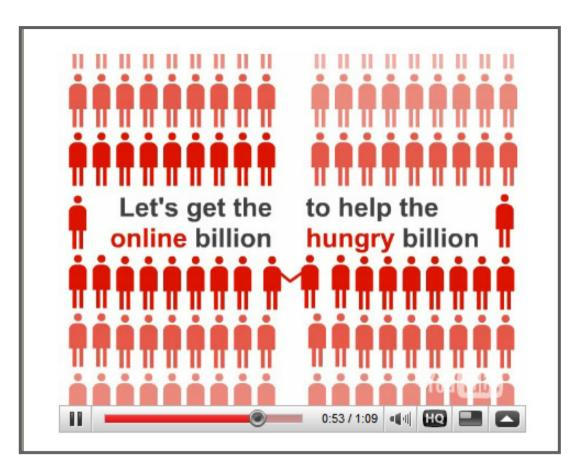
# ...some recent examples



## YouTube

#### YouTube - World Food Day -- WFP





"A billion YouTube views and a billion hungry people. Today, make your views count. Donate now to ease world hunger."

### What We're Doing Next



#### Africa GIS 2009

- Kampala, Uganda
- 26-30 October 09

#### **Map Maker training in Addis Ababa**


- •UN-ECA, WFP, FAO, OCHA, WHO, USAID...
- 29 October 6 November 09

#### **Random Hacks of Kindness**

- Co-sponsored by WB, MSFT, Y!, GOOG
- 12 November

#### **UN-Google Partnership Workshops/hackathon**

- 10+ google products
- co-organized with UNGIWG
- 19-20<sup>th</sup> November
- more UN participants welcome!!



#### Merci!



### France Lamy

flamy@google.com

#### Jeff Martin

jeffmartin@google.com