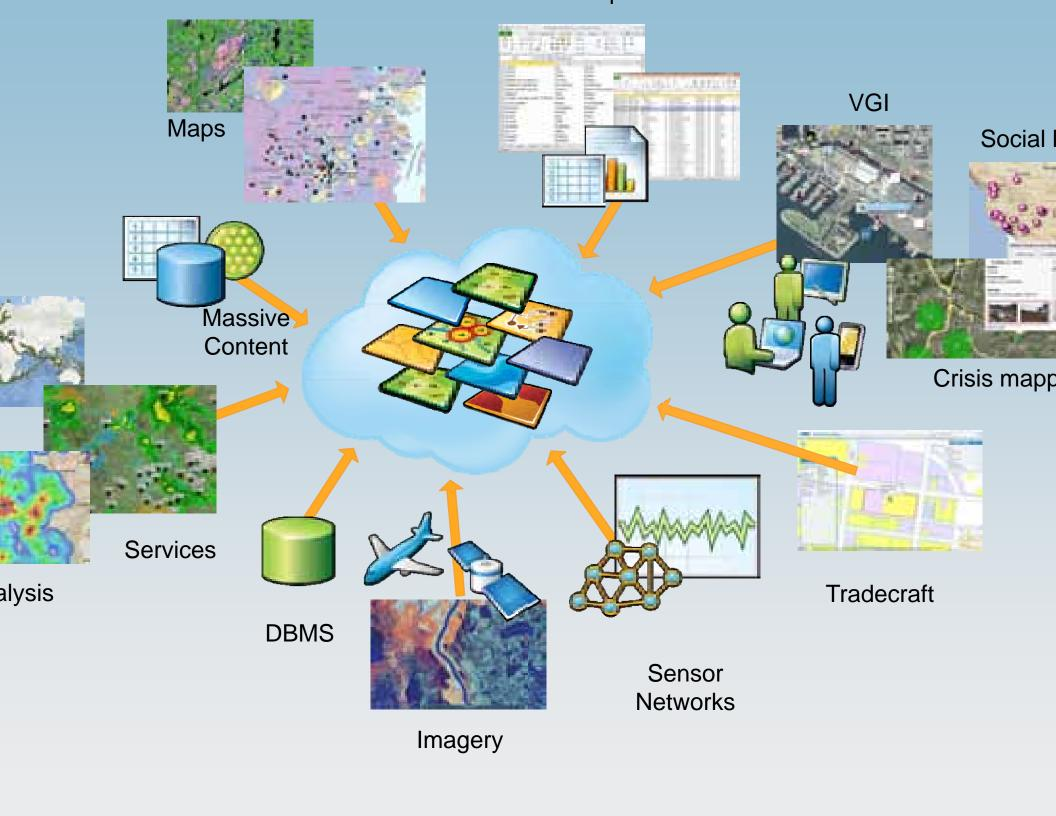
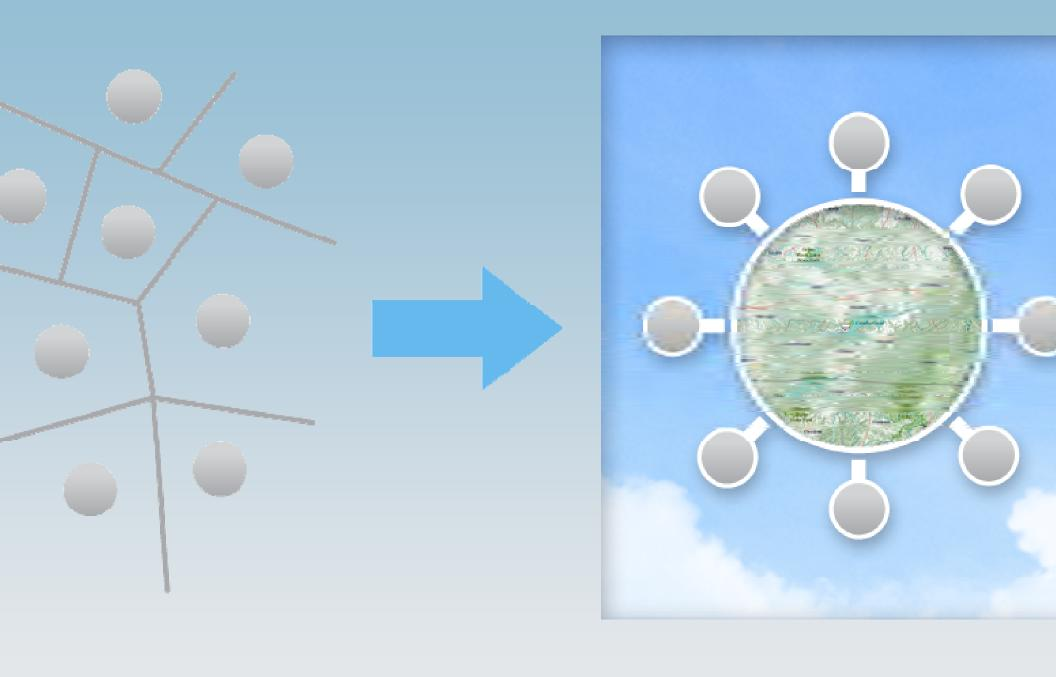






Easier more functional







IBM Cognos



force



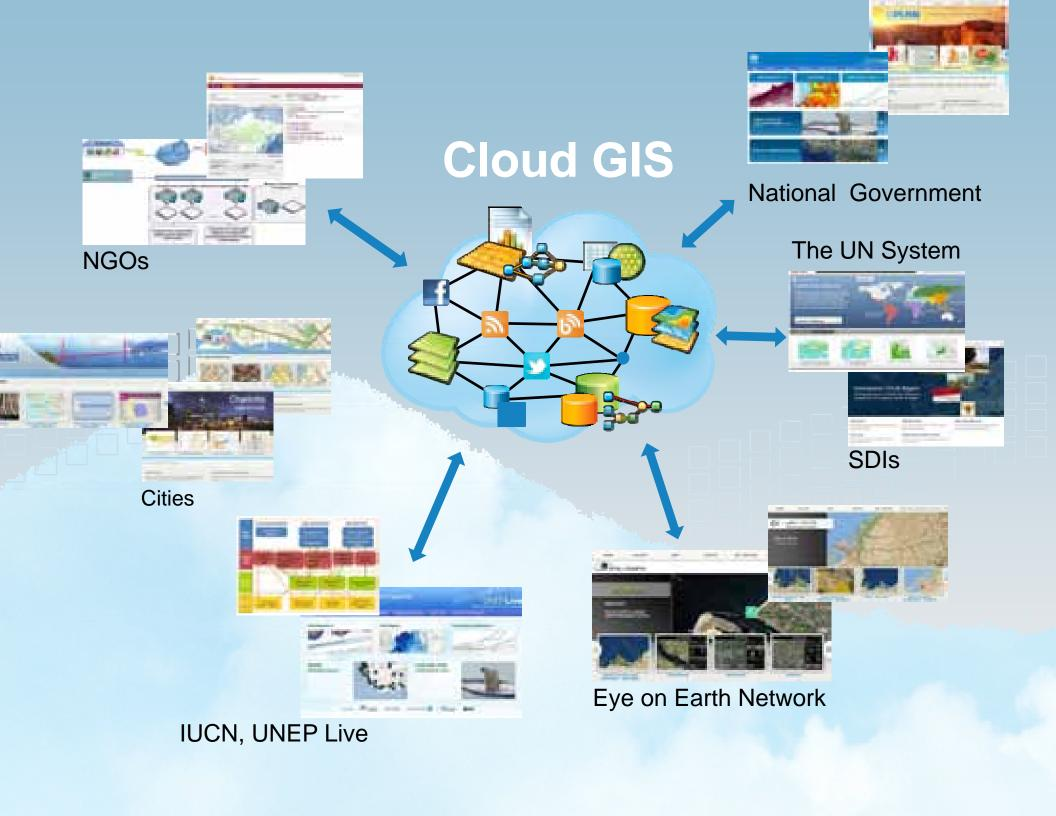
Esri Maps for Office











GIS Content Is Growing

grating the Best Available Data

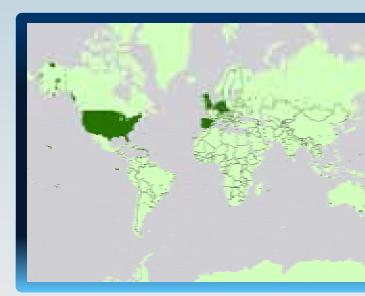


Geocoding

Tei

Routing Imagery

Topographic



Many Community Contributions

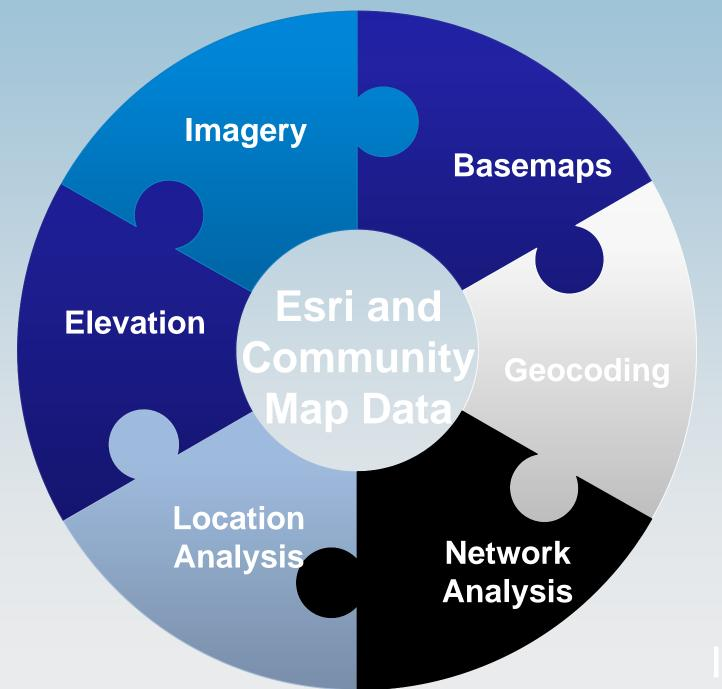
. . . Providing a Foundation for Your W

ntent is Published by Esri and Users

ilt by and for ArcGIS User Community



ontent is organized into set of themes, using Esri & Community D



It is all ab

Esri — Serving Our Users

Inderstanding Our World

Our Goals

- Advancing GIS and Geographic Science
- Promoting Spatial Thinking

Our Status

- Financially Strong and Growing
- Many Strong Relationships



SIS in Education

lelping Students Think Geographically



Non Profit Organization Program

rovides ArcGIS Training and Support

- Thousands of Organizations
- 80+ Countries



Supporting people who support others



naps and assistance for the following incidents









Flooding

Severe Weather

Earthquakes

Volcanoes

an help provide you with

software – temporary or replacement software for what has been or destroyed

a and Imagery

sulting, project assistance, and technical support

more about GIS for disaster relief

Global Incident Viewer

See where volcanoes, earthquakes, fires, and cyclones are happening right now.





Thank You

Emanuele Gennai | Global Affairs | Esri, Inc. egennai@esri.com