

ICIMOD activities in Disaster Risk Reduction

Deo Raj Gurung

Rajan Man Bajracharya

International Centre for Integrated Mountain Development

Kathmandu, Nepal

ICIMOD is an inter-governmental Institution with a regional mandate of HKH



FOR MOUNTAINS AND PEOPLE

UNESCO facilitating ICIMOD Establishment





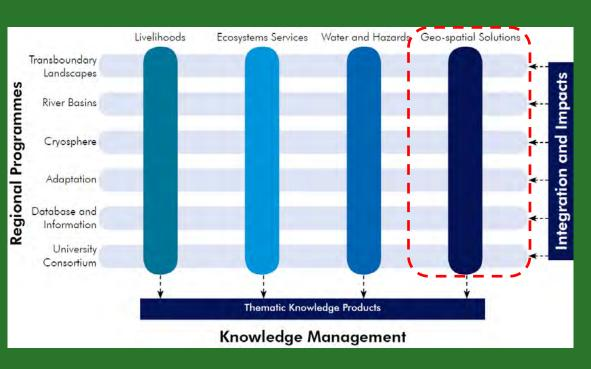
Regional Charter of HKH Eight Countries and Act of Parliament of Nepal for Headquarter Agreement



First ICIMOD Board of Governors Meeting August 1983 at Kathmandu

Strategic Thrust Areas








Identification of critical glacial lakes



FOR MOUNTAINS AND PEOPLE


Over 9000 glacial lakes in HKH region

Over 200 glacial lakes critical



Rapid response mapping





Strategic Partnership



FOR MOUNTAINS AND PEOPLE





Data Analysis Node (DAN)

Trained personal for PM



SERVIR-Himalaya




UN-SPIDER RSO

Receiving facility

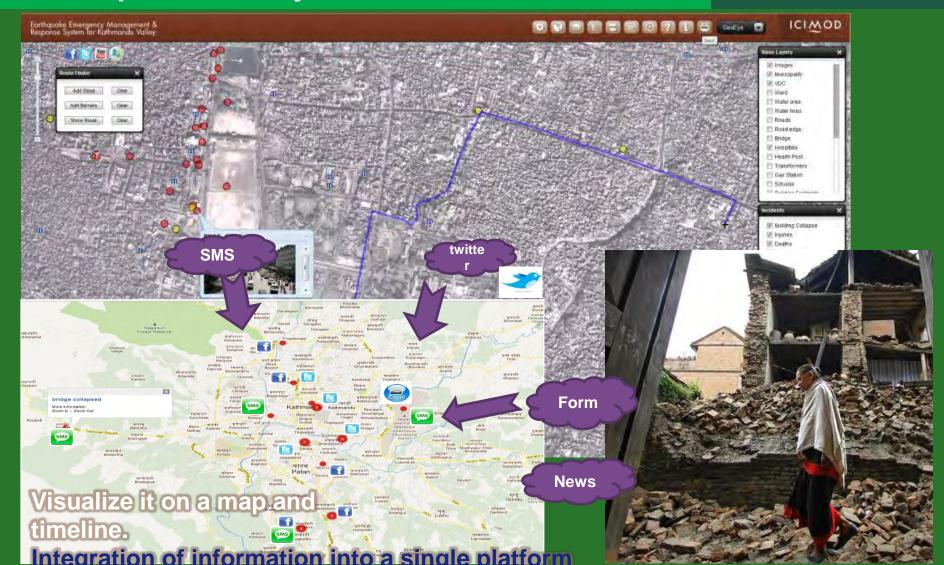







Kathmandu Valley Emergency Response System





Forest Fire Information Dissemination System





Multi-level HVR profiling



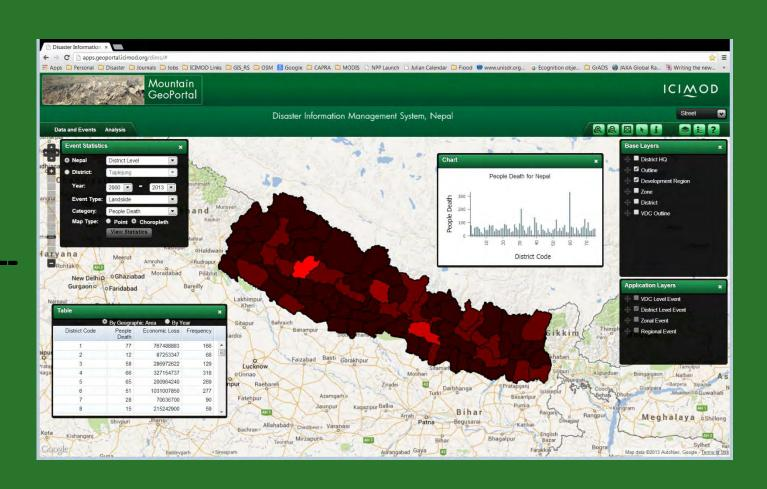
FOR MOUNTAINS AND PEOPLE

Topographic Data

> Disaster event database

Infrastructure database

Census database





FOR MOUNTAINS AND PEOPLE

Geographical scope

National Level (District level profile)

District Level (VDC level profile)

Local Level (Catchment level profile)

Information profile

Disaster frequency profile

Human loss profile

Economic loss profile

Damage Index profile

Disaster frequency profile

Human loss profile

Economic loss profile

Damage Index profile

Vulnerability profile

Risk profile

Input Data

Historical disaster event data

Historical disaster event data

Census data

Meteorological data

Physical data

Modelled data

Downscaled census data

Topographic data



FOR MOUNTAINS AND PEOPLE

Thank you for your attention!

Contact info: drgurung@icimod.org